Town of Cambridge

Smugglers Notch Ski Area

Stormwater Infrastructure Mapping Project





VTDEC – CLEAN WATER INITIATIVE PROGRAM, WATERSHED MANAGEMENT DIVISION

https://dec.vermont.gov/water-investment/cwi/solutions/developed-lands/idde

Jim Pease, Jim.Pease@vermont.gov David Ainley, David.Ainley@vermont.gov

Overview

This stormwater infrastructure mapping project was completed for the municipality by the Agency of Natural Resources Clean Water Initiative Program to supplement the existing drainage data collected by the town and with the intention of providing a tool for planning, maintenance, and inspection of the stormwater infrastructure.

The GIS maps and geodatabase are meant to provide an overall picture and understanding of the connectivity or connectedness of the storm system on both public and private properties. They can be used to: (1) raise the awareness of the need for regular maintenance, the generation and transport of nonpoint source pollution increases with increasing connectivity of a drainage system, (2) as a valuable tool for hazardous material spill planning and prevention, (3) for the detection and elimination of illicit discharges; outfall locations and system connectedness data are used as a base for locating illicit or illegal discharges of non-stormwater to the municipal storm system and tracing them up to the source, (4) better assist the municipality in planning and implementing combined stormwater-sewer separation projects, (5) inform options for cleaning up existing polluted stormwater discharges; this report provides information and guidance for potential retrofit treatment locations and opportunities, (6) assist municipalities and residents with emergency preparedness for large rainfall events (i.e. Tropical Storm or Hurricanes) or spring snowmelt runoff events, by keeping storm drains clean, clear and open a good deal of localized flooding could be prevented, and (7) the basis for a local stormwater ordinance or be used to help enhance an existing stormwater management program.

Project Summary

These drainage maps were created showing the paths that stormwater runoff travels from where it falls on impervious surfaces such as parking lots, roads, and rooftops, to the outfall points in various receiving waters. These maps show the stormwater infrastructure including features like pipes, manholes, catchbasins, and swales within a municipality. Data sources included data collected from field work, a mapping grade Trimble GPS unit, available state permit plans, record drawings, town plans, WWMD plans, existing GIS data from contractors, and the input and guidance of knowledgeable members from the municipalities.

A second goal of this project was to establish potential locations for Best Management Practice (BMP) stormwater retrofit sites. These are sites where stormwater treatment structures could be added and where they would be most cost effective and efficient for sediment and phosphorus or nitrogen removal. In order to develop a retrofit site list, drainage area subwatersheds were delineated around the drainage networks. Determining how the stormwater infrastructure was connected was necessary in determining the subwatershed drainage areas within the town.

Delineating the drainage areas was done using the stormwater infrastructure maps, along with satellite imagery, a Digital Elevation Model (DEM), and USGS topographic maps. These data sources were used to approximate where the land area within each municipality was draining to; as well as where the high points were that divided the sub-drainage areas. The completed maps show the drainage coverage for essentially the entire municipality, but with a focus on areas with greater concentrations of impervious cover.

Impervious cover layers were created by either hand digitization or by using a method of raster pixel calculation (with ArcGIS spatial analyst extension) to create a vegetation index from the National Agricultural Imagery Program (NAIP) 16 orthophotos. The area which contrasted with the vegetation represents impervious surfaces and was then modified with buffered water and roads layers to make it more accurate. A more detailed explanation of this process is available in a separate document. The impervious layer was used to calculate the

percent of each delineated drainage area that would generate stormwater runoff. The percentage of impervious surface number for each subwatershed was then adjusted with a connectivity rating. A rating was assigned to each drainage area polygon describing how directly connected the impervious surfaces within that subwatershed are to the receiving water. By adjusting the percent impervious area numbers with this connectivity rating the effective impervious area (EIA) was established for each subwatershed (*Sutherland*, 1995). This effective impervious number is a more accurate description of the amount of runoff produced by each of the subwatersheds because it helps to take factors such as infiltration into account.

After the effective impervious numbers were calculated for the subwatersheds the Simple Method was used to estimate the annual sediment (TSS) and phosphorus (TP) or Nitrogen (TN) loads generated by each subwatershed. The Simple method uses information which includes the adjusted impervious value, average annual rainfall for the location, total subwatershed area, and a given pollutant concentration value to calculate an annual load for various pollutants (*Schueler*, 1987). Pollutant loads estimated by the Simple Method in this project are planning level estimates and are meant to give a general idea of the amounts of sediment or nutrient wash-off produced by each subwatershed for prioritization purposes. Subwatersheds were then prioritized, using the loading calculations as well as other criteria, and given Action List numbers ranging from 1 to 3 (one being the highest priority). The Action List number depends both upon loading values and feasibility of potential retrofit treatment options. Potential retrofit options listed in the TARGET maps are based on field observations and not on actual availability of land or willingness of landowner.

Water Quality Volume (WQv – the amount of storage needed to treat stormwater from a 0.9-1.0-inch storm) and Channel Protection Volume (CPv – the volume of storage that is needed to hold and slowly release stormwater for a 2.1inch rain event) were also calculated for delineated subwatershed areas. CPv calculations are only applicable if the receiving water is not a large body of water and is therefore susceptible to channel erosion. These numbers were used in the retrofit recommendation process because the volume of water to be treated was a key factor in determining the type of retrofit.

Project References

Schueler, T. 1987. Technical Documentation of a Simple Method for Estimating Urban Storm Pollutant Export. Controlling Urban Runoff: A Practical Manual for Planning and Designing Urban BMPs. Appendix A.

Schueler, T. et.al., 2007. Urban Stormwater Retrofit Practices, Version 1.0. Manual 3, Center for Watershed Protection, August 2007.

Sutherland, R. 1995. Methodology for Estimating the Effective Impervious Area of Urban Watersheds. Technical Note 58 – Pervious Area Management. Watershed Protection Techniques. Vol. 2, No. 1

*All data was created in an ArcGIS 10 Geodatabase format and is available from VTDEC.

Act 64 Municipal Roads General Permit (MRGP)

The 2015 Vermont Legislature adopted Act 64 which will require all municipalities to address stormwater runoff from all hydrologically connected existing municipal roads. In January 2018 the final general permit was issued; municipalities must file a notice of intent to comply with the permit by July 31, 2018. As part of this permit all municipalities will be required, as explained below, to evaluate connected road segments with catch basin served infrastructure to determine compliance with MRGP Standards by December 31, 2020 as part of their road erosion inventory. The permit will require:

- Municipalities to develop road stormwater management plans. These plans will include a comprehensive (1) Road Erosion Inventory (REI) of hydrologically-connected road segments and (2) an Implementation Table.
- The inventory will include an evaluation of municipal hydrologically-connected road segments to determine if they meet the MRGP standards.
- Those road segments that do not currently meet MRGP standards and that can impact waterways will be
 prioritized for remediation within the Implementation Table. DEC has developed an Implementation TablePortal for this purpose.

Municipalities will submit annual reports to DEC due on April 1st starting in 2019. The Annual Reports will document progress in upgrading roads to meet MRGP standards. Municipalities will be able to use the spread sheet, mentioned above, for annual compliance reporting requirements. This report and the mapping information contained in it can be used by municipalities to develop the plan for the <u>paved road segments with catchbasins that are hydrologically directly connected</u>. The map(s) and data provided with this report indicate where these road segments outfalls are located using the best available mapping information DEC has to date. The MRGP standard for paved roads with catch basins is that any outfalls that are eroded will have to be stabilized with practices such as stone aprons, culvert headwalls, and stone-lined ditches. As with other classes of roads covered by this permit the municipality should first check the maps provided. DEC suggests municipalities take the following steps to check the maps and/or data provided to determine what outfalls will require municipal attention for erosion repair:

- 1. Using the provided maps and/or data as a guide confirm that the road draining to this outfall is paved, and the discharge pipe from those catchbasins is directly discharging to waters of the state. Include any outfall from these road segments that discharges within 500 linear feet of surface waters.
- 2. Using the maps locate the outfall and note any level of erosion present in the outfall and/or in the 500 foot or less long swale between the pipe outlet and waters of the state.
- 3. Prepare a list of all outfalls with notes pertaining to the erosion using the Guidance and Field Sheet or the i-phone application.

Inventory Guidance:

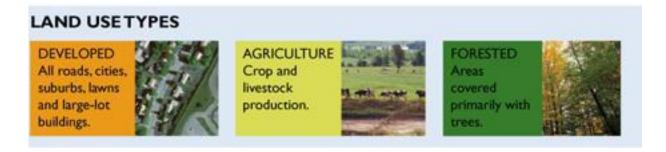
 $\frac{http://dec.vermont.gov/sites/dec/files/wsm/stormwater/docs/Permitinformation/MunicipalRoads/sw_MRGP_PavedRoadsWithCathBasins_REI-Supplement.pdf$

Field Sheet (use form C only):

 $\frac{http://dec.vermont.gov/sites/dec/files/wsm/stormwater/docs/Permitinformation/MunicipalRoads/sw_MRGP_RoadErosionInventory.pdf$

i-phone application: Please contact Ryan Knox at Ryan.Knox@vermont.gov

Lamoille River and Malletts Bay Nonpoint Phosphorus Overview



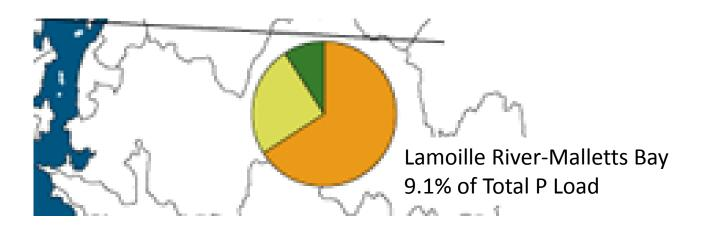
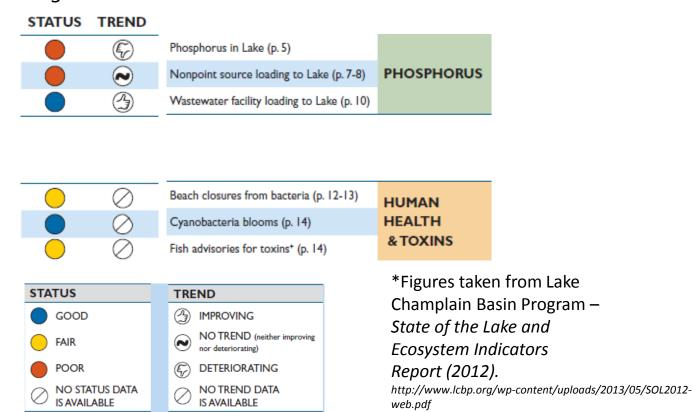
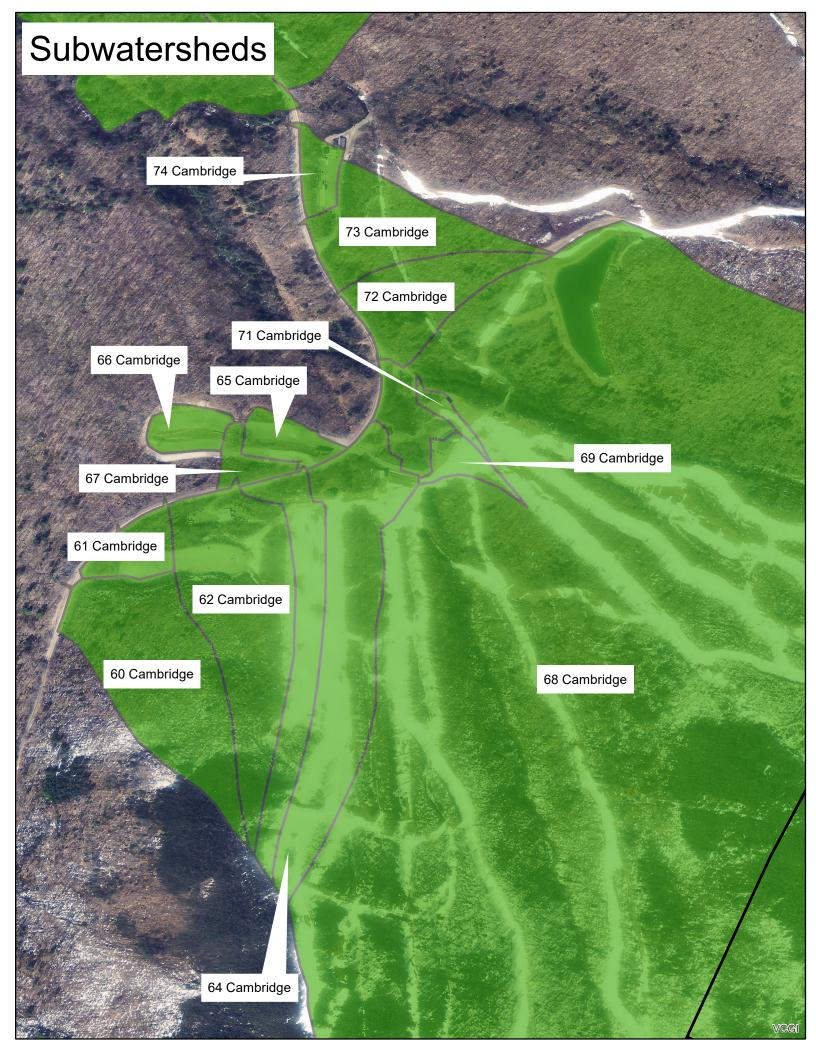


Figure shows the breakdown of contributions from developed, agricultural and forested land sources in the Lamoille River Watershed to Total Phosphorus loading of the Malletts Bay lake segment.













Subwatershed Data

Tables showing calculations and Priority drainage area retrofit possibilities

This is a key showing the abbreviations of the different funding programs listed in the calculation sheets.

Abbreviation Key					
Code	Funding Program				
ERP/CWIP	VTDEC Clean Water Initiative Program				
LCBP	Lake Champlain Basin Program				
SRF	Clean Water State Revolving Loan Fund				
VTrans	Vermont Agency of Transportation				

This is a key showing the abbreviations of the different stormwater treatment structures or practices listed in the calculation sheets.

Abbreviation Key							
Code	Structure Type						
BB	Baffle Box						
BFCB	Baffled Catchbasin						
BRA	Bioretention Area or Raingarden						
BS	Buffer Strip (25' Min.)						
СВ	Catch Basin						
CBI	Catch Basin Insert						
CD	Check Dam						
CR or ESRD	Impervious Disconnection Credits						
DS	Dry Swale						
DW	Drywell						
EDPMP	Extended Detention Pond with Micropool						
GS	Grass Swale						
IB	Infiltration Basin						
IG	Infiltration Gallery						
MOD	Modifications/upgrade to 2002 SW standards						
OF	Overland Flow						
OGF	Organic Underground Filter						
POP	Pocket Pond						
PP	Perforated Pipe for infiltration						
PS	Pump Station						
RDD	Roof Drain Disconnect						
RR	Rock Riprap						
RS	Riprap Swale						
SB	Sediment Basin						
SF	Surface Sand Filter						
SS-SF	Swirl Separator – Sand Filter						
SS OR VS	Swirl Separator						
SWPPP	Stormwater Pollution Prevention Plan						
TT	Treatment Tank						
UD	Underdrain in basin						
WL	Wetland (Constructed)						
WP	Wet Pond (Retention)						
WS	Wet Swale						

/atershed Number	Action List #	Proposed Action	Proposed or Existing Stormwater Treatment Practice	Permit Number	Watershed Area (Acres)	Percent Mapped Impervious Area (MIA)	Sediment Load with Current Reductions (lbs.)	Sediment Load with Priority Action (lbs.)	Phosphorus Load with Current Reductions (lbs.)	Phosphorus Load with Priority Actio (lbs.)
rater stream to		4 surface sand filters or	Tractice	· cime ivamber	(Acres)	(11124)	neddetions (ibbi)	Action (1231)	ricudelions (ibsi)	(ibsi)
		raingardens with								
	1	underdrains in parking								
13 Cambridge		medians	BRA/CB/WP	3795-9010	3.4	67.3	923	739	3.85	3.46
14 Cambridge			СВ		0.3	70.5	227	227	0.63	0.63
15 Cambridge			CB/GS		1.8	42.4	869	869	2.41	2.41
16 Cambridge			OF/CB/GS		1.0	52.7	546	546	1.52	1.52
17 Cambridge			SB/GS/CB		3.3	30.9	813	813	2.38	2.38
		Linear surface sand filter								
	1	or rain garden in front of								
18 Cambridge		first CB	BRA/OF/CB/WP		0.9	73.7	614	368	1.92	1.53
19 Cambridge			СВ		0.1	57.1	90	90	0.25	0.25
	1	Add limestone to iron								
20 Cambridge		seep near Morse lift line	RR/GS/WP		13.8	16.3	2224	2224	6.95	6.95
21 Cambridge			OF		95.2	0.1	6315	6315	17.54	17.54
22 Cambridge			OF/GS	_	1.6	3.2	118	118	0.33	0.33
23 Cambridge		Add limestone to iron	CB/GS/SB/WP	3117-9010	6.5	29.6	222	222	1.54	1.54
		seep behind 165 West								
	1	Hill. Plant stream buffer								
24 Cambridge		along west side of	CB/GS/SB/BRA/WP	3117-9010	41.1	17.6	849	764	4.72	4.25
25 Cambridge		along west side of	GS/CB/WP	3117 3010	4.8	42.3	270	270	2.25	2.25
26 Cambridge			CB/GS/EDP/CD		5.4	47.2	361	361	3.01	3.01
27 Cambridge	+		CB		0.4	28.9	127	127	0.35	0.35
28 Cambridge	+		CB/EDP/CD		0.6	88.1	122	122	1.02	1.02
29 Cambridge	-		OF/BRA	6468-INDS	0.3	32.4	13	13	0.04	0.04
		Bioretention/raingarden	,					-		+
	2	on east side of Tennis								
30 Cambridge		Courts	BRA/CB/GS/SB		2.1	57.2	978	489	3.30	1.15
31 Cambridge			IG/CB		0.2	98.4	54	54	0.38	0.38
32 Cambridge			CB/GS		2.2	53.5	1421	1421	3.95	3.95
33 Cambridge			GS/DW		1.4	51.4	131	131	0.36	0.36
		Infiltration gallery or								
	2	basin behind 389 Mt								
34 Cambridge		View Drive	IG/CB/GS/CD		1.3	49.5	677	203	1.98	0.50
35 Cambridge			DW		0.4	21.1	11	11	0.03	0.03
36 Cambridge			GS/CB/SB		0.7	21.3	21	21	0.17	0.17
	1	Enlarge existing pond at								
37 Cambridge		22 Wood Run Drive	MOD/GS/2EDP	3117-9015	2.8	22.5	71	64	0.59	0.47
38 Cambridge			CB/SB	1	0.4	64.4	46	46	0.39	0.39
39 Cambridge			GS/CB	3117-9015	10.4	3.7	147	147	1.23	1.23
40 Cambridge			GS/OF/EDP	3117-9015	5.1	18.4	329	329	1.22	1.22
41 Cambridge			GS/OF/EDP	3117-9015	6.1	13.8	108	108	0.90	0.90
42 Cambridge			GS/OF/2EDP	3117-9015	44.7	6.9	643	643	5.36	5.36
43 Cambridge			GS/OF/CB/EDP	3117-9015	11.7	6.6	167	167	1.39	1.39
45 C! : !			cn/cs		10.5	2.4	222	222	2 7 7	
45 Cambridge			CB/GS	1	13.6	3.1	993	993	2.76	2.76
46 Cambridge			GS/OF	2490 0045 4	9.0	19.5	1520	1520	4.22	4.22
47 Cambridge			CB/GS/3WP	3489-9015.1	41.8	9.1	637	637	5.30	5.30
48 Cambridge	1		OF/GS	2490 0015 1	17.1	5.8	1422	1422	3.95	3.95
49 Cambridge			OF/GS/CD	3489-9015.1	4.1	22.5	132	132	1.10	1.10
50 Cambridge			CB/GS/EDP	3489-9010	7.5	36.2	335	335	2.79	2.79
51 Cambridge			CB/GS/EDP	3489-9010	1.9	35.4	82 175	82 175	0.69	0.69
52 Cambridge	+		CB/GS/EDP	3489-9010	5.1	29.8	175	63	1.46	1.46
53 Cambridge	+		OF/GS OF/WP	3489-9010	4.1	5.8	63		0.52	0.52
54 Cambridge 55 Cambridge	1	+	GS//OF	+	30.4 199.3	2.1	2127 14253	2127 14253	5.91 39.59	5.91 39.59

Cambridge - Sul	bwatershed P	rioritization	and Recommenda	ntions						
Watershed Number	Water Quality Volume (Acre- Feet)	Channel Protection (Acre-Feet)	Watershed Number	Estimated Basin Construction Cost	Estimated Other BMP Construction Cost	Cost of Sediment Removal Per Pound (based on annual sediment load)	Cost of Nitrogen or Phosphorus Removal Per Pound (based on annual nutrient load)	Assistance Program	# LID-Roof Raingardens to Treat Water Quality Volume	Raingarden Cost
13 Cambridge	0.13	FALSE	13 Cambridge		\$5,000	\$27	\$12,998	SRF	65	\$30,034
14 Cambridge	0.01	FALSE	14 Cambridge		,	·	, ,	SRF	6	\$2,950
15 Cambridge	0.05	FALSE	15 Cambridge					SRF	25	\$11,312
16 Cambridge	0.03	FALSE	16 Cambridge					SRF	15	\$7,106
17 Cambridge	0.05	FALSE	17 Cambridge					SRF	26	\$11,760
18 Cambridge	0.04	0.07	18 Cambridge		\$15,000	\$61	\$39,106	SRF	22	\$9,983
19 Cambridge	0.01	FALSE	19 Cambridge					SRF	3	\$1,174
20 Cambridge	0.16	FALSE	20 Cambridge		\$1,000	NA	NA	SRF	79	\$36,175
21 Cambridge	0.36	0.01	21 Cambridge		ļ			SRF	179	\$82,179
22 Cambridge	0.01	0.01	22 Cambridge	-	+			SRF	3	\$1,538
23 Cambridge	0.06	0.21	23 Cambridge	-	+			SRF	31	\$14,432
24 Cambridge	0.24	0.80	24 Cambridge		\$3,000	\$35	\$6,360	SRF	120	\$55,241
25 Cambridge	0.08	FALSE	25 Cambridge					SRF	38	\$17,536
26 Cambridge	0.10	FALSE	26 Cambridge					SRF	51	\$23,463
27 Cambridge	0.01	FALSE	27 Cambridge					SRF	4	\$1,647
28 Cambridge	0.03	FALSE	28 Cambridge					SRF	17	\$7,955
29 Cambridge	0.00	FALSE	29 Cambridge					SRF	2	\$864
30 Cambridge	0.08	FALSE	30 Cambridge	\$72,276		\$148	\$33,723	SRF	40	\$18,172
31 Cambridge	0.02	FALSE	31 Cambridge	ψ, 2, 2, 0		\$1.0	\$55)7.25	SRF	8	\$3,517
32 Cambridge	0.08	FALSE	32 Cambridge					SRF	40	\$18,492
33 Cambridge	0.04	FALSE	33 Cambridge					SRF	18	\$8,493
<u> </u>										
34 Cambridge	0.04	FALSE	34 Cambridge	\$38,925		\$82	\$26,150	SRF	21	\$9,787
35 Cambridge	0.00	FALSE	35 Cambridge					SRF	2	\$721
36 Cambridge	0.01	FALSE	36 Cambridge					SRF	3	\$1,339
37 Cambridge	0.02	FALSE	37 Cambridge		\$10,000	\$1,412	\$84,733	SRF	10	\$4,607
38 Cambridge	0.01	0.03	38 Cambridge		1			SRF	7	\$3,012
20 C	00.	EA. 65	20.6					CDE	24	60.534
39 Cambridge	0.04	FALSE	39 Cambridge	-	1			SRF	21	\$9,571
40 Cambridge	0.03	FALSE	40 Cambridge	1	1			SRF SRF	15 15	\$7,125
41 Cambridge	0.03 0.18	FALSE FALSE	41 Cambridge	1	+			SRF	91	\$7,019 \$41,848
42 Cambridge 43 Cambridge	0.18	FALSE	42 Cambridge 43 Cambridge	1	+			SRF	24	\$41,848 \$10,875
43 Campfluge	0.05	FALSE	45 Cambridge	1	1			SVL	24	\$10,075
45 Cambridge	0.06	FALSE	45 Cambridge					SRF	28	\$12,926
46 Cambridge	0.09	FALSE	46 Cambridge	1	1			SRF	43	\$19,783
47 Cambridge	0.18	FALSE	47 Cambridge	1	1			SRF	90	\$41,418
48 Cambridge	0.08	FALSE 0.10	48 Cambridge	1	1			SRF	40	\$18,503
49 Cambridge	0.04	0.10 FALSE	49 Cambridge 50 Cambridge	1	 			SRF SRF	19 47	\$8,581 \$21,797
50 Cambridge 51 Cambridge	0.09	0.07	50 Cambridge 51 Cambridge		-			SRF	12	\$21,797
52 Cambridge	0.02	0.07	51 Cambridge 52 Cambridge		-			SRF	25	\$11,412
53 Cambridge	0.03	0.17	53 Cambridge	1	+			SRF	9	\$4,070
	0.02	0.05	33 Carristinge		1	1	1			
54 Cambridge	0.12	0.07	54 Cambridge					SRF	60	\$27,673

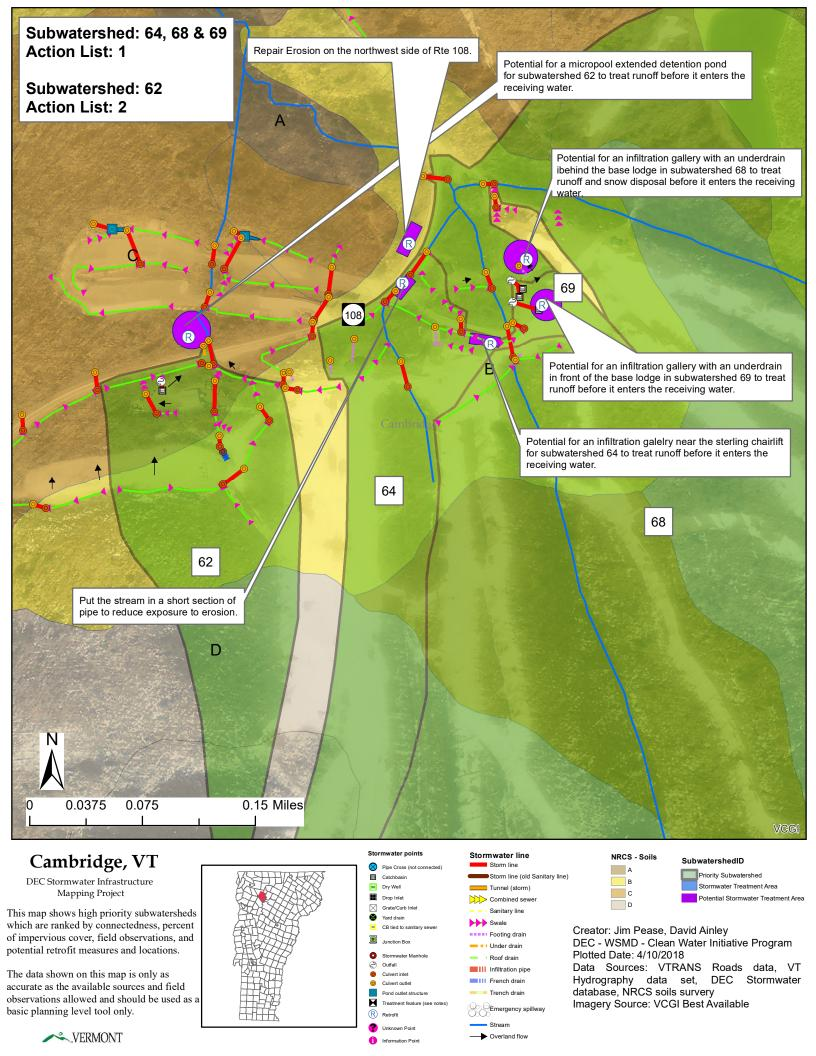
mpridge - Subwate	ersned Prioritizati	on and Recommendations	T							
	Action List #		Proposed or Existing			Percent Mapped	Sediment Load	Sediment Load	Phosphorus Load	Phosphorus Load
			Stormwater Treatment		Watershed Area	Impervious Area	with Current	with Priority	with Current	with Priority Action
Watershed Number		Proposed Action	Practice	Permit Number	(Acres)	(MIA)	Reductions (lbs.)	Action (lbs.)	Reductions (lbs.)	(lbs.)
56 Cambridge			GS/OF/WP		71.1	5.8	5886	5886	16.35	16.35
57 Cambridge			OF/GS		23.3	2.0	1624	1624	4.51	4.51
58 Cambridge			OF/GS		14.7	4.0	1119	1119	3.11	3.11
59 Cambridge			OF/GS		5.0	3.3	364	364	1.01	1.01
60 Cambridge			OF/GS		16.8	2.5	1190	1190	3.31	3.31
61 Cambridge			OF/GS		3.0	32.4	867	867	2.41	2.41
	2	Micropool Extended Detention basin below Rte 108 and above upper parking lot.	·							
C2 Combridge			EDD/CD/CS/OF		47.5	44.4	2274	455	6.22	2.70
62 Cambridge			EDP/CB/GS/OF		17.5	14.1	2274	455	6.32	3.79
63 Cambridge			OF/GS		8.6	5.7	708	708	1.97	1.97
	1	Repair erosion on NW side of Rte 108. Put stream in short section of pipe to reduce exposure to erosion on E side of Rte 108. Infiltration gallery near Sterling Chairlift.								
64 Cambridge			RR/IG/SD/OF/GS		18.7	5.4	1518	1214	4.22	3.37
65 Cambridge			GS/EDP		2.6	59.4	251	251	2.09	2.09
66 Cambridge			GS/EDP		2.3	64.4	258	258	2.15	2.15
67 Cambridge			GS/OF		1.7	23.3	337	337	0.94	0.94
		Infiltration basin below								
	1	baselodge rear parking								
68 Cambridge		area	IB/OF/GS		796.6	0.2	52905	-476145	146.96	132.26
		Infiltration gallery with								
	1	underdrain in front of								
69 Cambridge		base lodge	IG/CB/GS		1.8	41.6	850	425	2.36	1.77
71 Cambridge			OF/GS		0.9	13.3	108	108	0.30	0.30
72 Cambridge			OF/GS		7.5	9.3	748	748	2.08	2.08
73 Cambridge			OF/GS		8.9	8.8	865	865	2.40	2.40
74 Cambridge			OF/GS		2.0	47.1	919	919	2.55	2.55
75 Cambridge		1	OF/GS		61.6	0.5	4108	4108	11.41	11.41
		Repair erosion on						1	1	1
76 Cambridge	1	Desjardins Rd	RR/OF/GS		42.4	2.6	3023	2419	8.40	6.72
		Add Bioretention						†	1	1
		/Raingarden for Rte 108								
	2	runoff in front of 4402								
77 Cambridge		Rte 108	BRA/OF/GS/CD/SB		32.0	13.0	1567	1254	6.53	5.22
		Add Extended detention	-, -, -, -, -, -, -, -, -, -, -, -, -, -		32.0	15.0	1307	2234	0.55	3.22
	1	basin north of 47 North								1
78 Cambridge		Hill Dr	EDP/OF/GS		10.6	11.8	1220	244	3.39	2.03
		חווו עו								
79 Cambridge	I		GS/OF		67.6	2.5	4798	4798	13.33	13.33
80 Cambridge			GS/OF		55.0	2.1	3854	3854	10.70	10.70

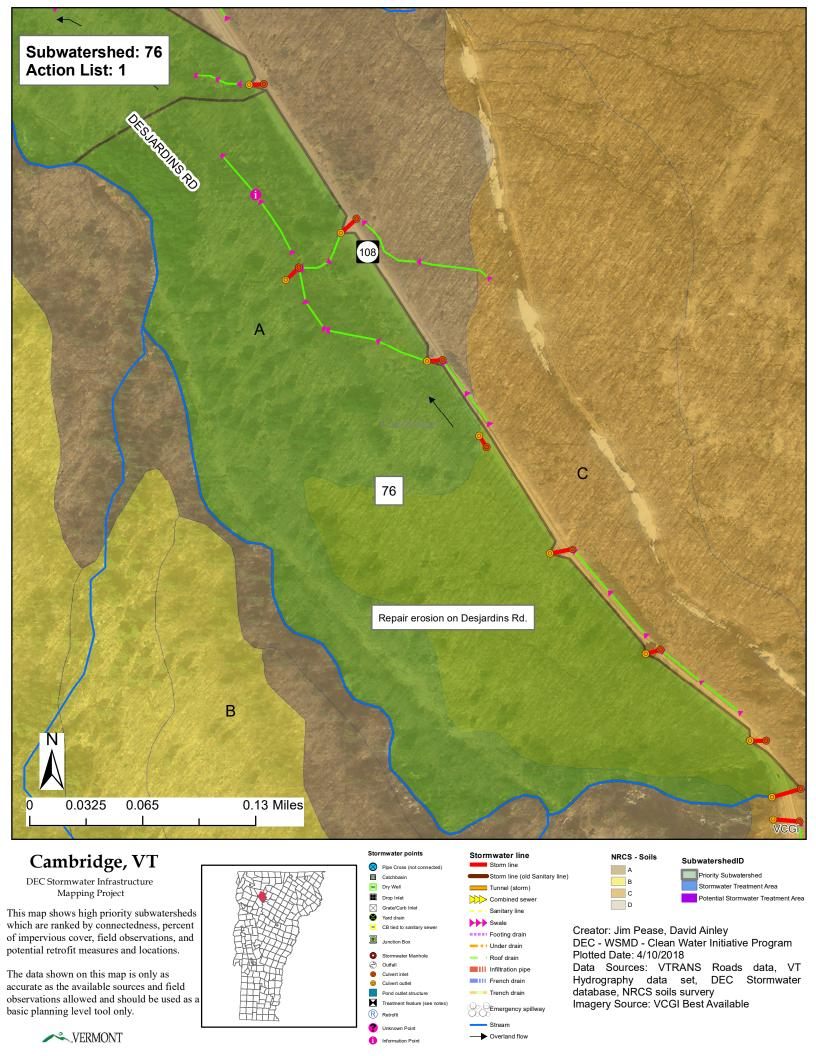
Cambridge - Subv	vatershed Prioritiz	ation and Rec	ommendations							
Watershed Number	Water Quality Volume (Acre- Feet)	Channel Protection (Acre-Feet)	Watershed Number	Estimated Basin Construction Cost	Estimated Other BMP Construction Cost	Cost of Sediment Removal Per Pound (based on annual sediment load)	Cost of Nitrogen or Phosphorus Removal Per Pound (based on annual nutrient load)	Assistance Program	# LID-Roof Raingardens to Treat Water Quality Volume	Raingarden Cost
56 Cambridge	0.33	0.45	56 Cambridge				,	SRF	167	\$76,599
57 Cambridge	0.09	0.05	57 Cambridge					SRF	46	\$21,130
58 Cambridge	0.06	FALSE	58 Cambridge					SRF	32	\$14,557
59 Cambridge	0.02	0.02	59 Cambridge					SRF	10	\$4,734
60 Cambridge	0.07	0.05	60 Cambridge					SRF	34	\$15,490
61 Cambridge	0.05	0.11	61 Cambridge					SRF	25	\$13,490
of camprage	0.03	0.11	or cumbridge					3	25	ÿ11,202
62 Cambridge	0.13	0.27	62 Cambridge	\$39,227		\$22	\$15,527	SRF	64	\$29,589
63 Cambridge	0.04	0.05	63 Cambridge					SRF	20	\$9,219
64 Cambridge	0.09	0.11	64 Cambridge		\$10,000	\$33	\$11,860	SRF	43	\$19,750
65 Cambridge	0.07	0.17	65 Cambridge					SRF	35	\$16,327
66 Cambridge	0.07	0.16	66 Cambridge					SRF	36	\$16,756
67 Cambridge	0.02	0.04	67 Cambridge					SRF	10	\$4,388
68 Cambridge	2.99	0.20	68 Cambridge		\$10,000	\$0	\$680	SRF	1497	\$688,445
69 Cambridge	0.05	0.08	69 Cambridge	\$44,002		\$104	\$74,528	SRF	24	\$11,063
71 Cambridge	0.01	0.01	71 Cambridge					SRF	3	\$1,410
72 Cambridge	0.04	0.08	72 Cambridge					SRF	21	\$9,738
73 Cambridge	0.05	0.09	73 Cambridge					SRF	24	\$11,262
74 Cambridge	0.05	0.11	74 Cambridge					SRF	26	\$11,955
75 Cambridge	0.23	0.03	75 Cambridge					SRF	116	\$53,457
76 Cambridge	0.17	0.12	76 Cambridge		\$5,000	\$8	\$2,977	SRF	86	\$39,343
77 Cambridge	0.22	FALSE	77 Cambridge		\$5,000	\$16	\$3,829	SRF	111	\$50,978
78 Cambridge	0.07	FALSE	78 Cambridge	\$21,056		\$22	\$15,527	SRF	35	\$15,882
79 Cambridge	0.27	FALSE	79 Cambridge					SRF	136	\$62,432
80 Cambridge	0.22	FALSE	80 Cambridge					SRF	109	\$50,149
81 Cambridge	0.10	FALSE	81 Cambridge					SRF	52	\$23,960

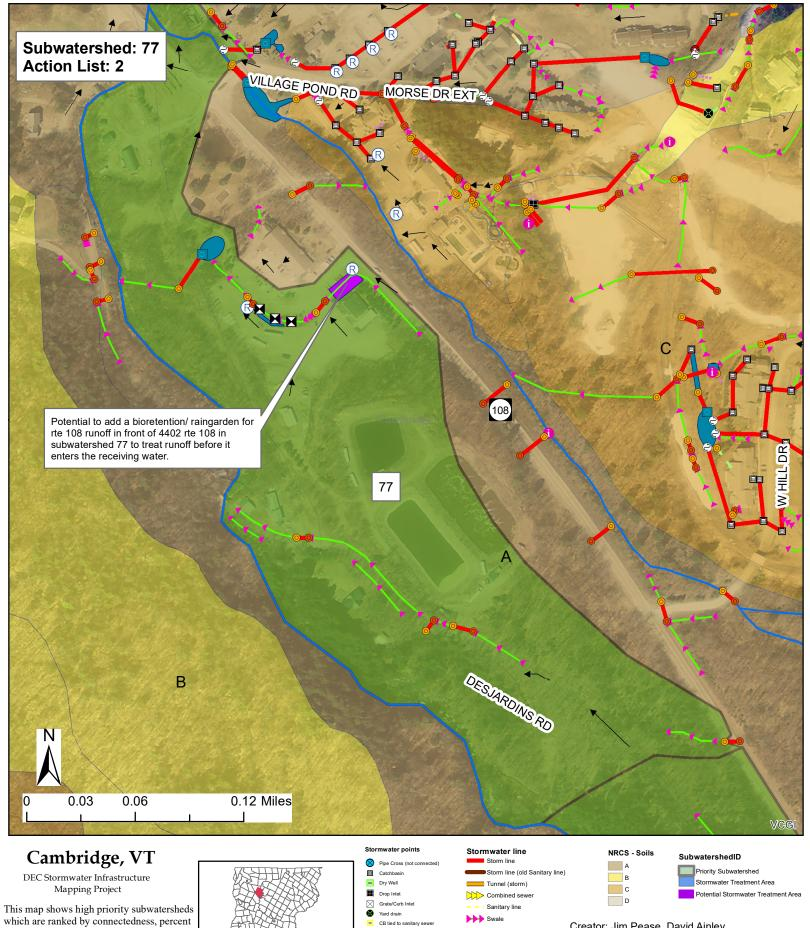
Target Maps

Showing Priority Action List Drainage Areas

And Potential Retrofit Locations

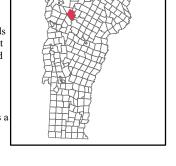






of impervious cover, field observations, and potential retrofit measures and locations.

The data shown on this map is only as accurate as the available sources and field observations allowed and should be used as a basic planning level tool only.



Footing drain Under drain Outfall Infiltration pipe French drain Culvert outlet Emergency spillway

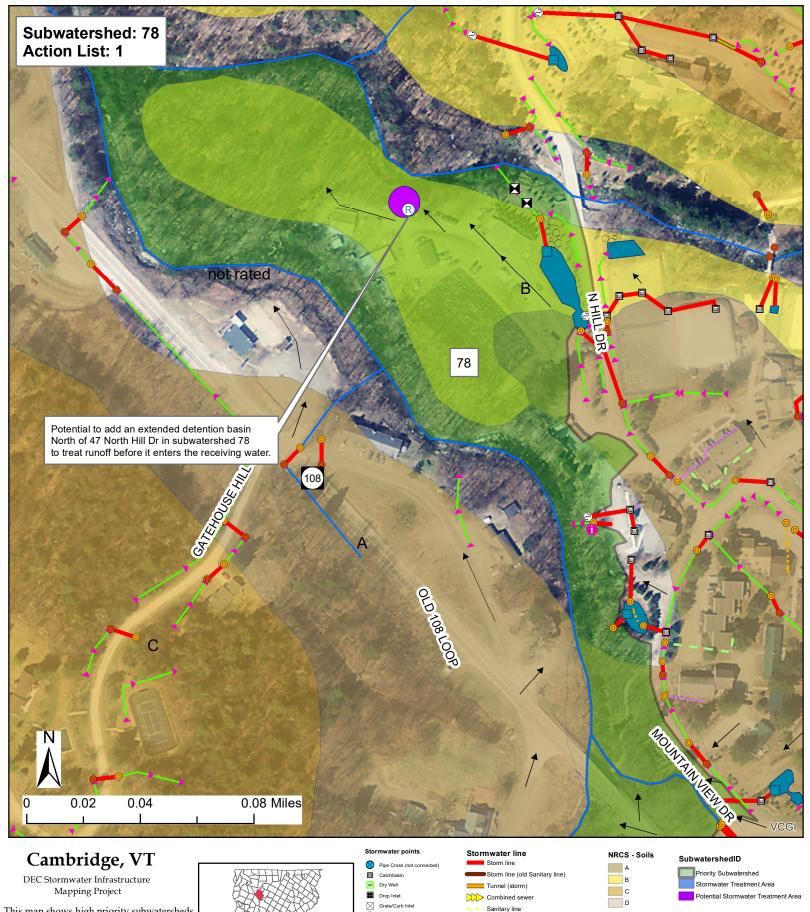
Overland flow

٥

Creator: Jim Pease, David Ainley DEC - WSMD - Clean Water Initiative Program Plotted Date: 4/10/2018 Data Sources: VTRANS Roads data, VT Hydrography data set, DEC Stormwater database, NRCS soils survery

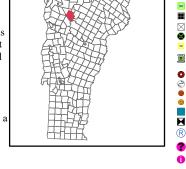
Imagery Source: VCGI Best Available

.VERMONT



This map shows high priority subwatersheds which are ranked by connectedness, percent of impervious cover, field observations, and potential retrofit measures and locations.

The data shown on this map is only as accurate as the available sources and field observations allowed and should be used as a basic planning level tool only.



Dry Weil Dry Inlet Grate/Curb Inlet Grat

Overland flow

Creator: Jim Pease, David Ainley
DEC - WSMD - Clean Water Initiative Program
Plotted Date: 4/10/2018
Data Sources: VTRANS Roads data, VT
Hydrography data set, DEC Stormwater database, NRCS soils survery

Imagery Source: VCGI Best Available

.VERMONT

Spill Control

and

Vermont Hazardous Waste Management Regulations

Have a spill control plan for accidental spills at municipal facilities and on municipal streets

These stormwater infrastructure maps show the connectivity of the stormwater system for the municipality as accurately as it could be determined with the collected and existing data. In the event of a spill this can be a valuable tool for controlling spills and in spill response.

Towns should be equipped with suitable equipment to contain and clean up spills of hazardous materials. Accidental spills of materials can be sources of runoff pollution if not addressed appropriately. If possible Towns should be prepared to address spills on municipal streets while at the same time contacting the state Waste Management Division. DPW managers should be aware of all applicable requirements and should contact regulatory authorities if requirements are not known.

All spills should be cleaned up immediately after they occur. For municipal facilities the creation of a site specific spill control and response plan in combination with spill response training for designated on-site personnel can be effective in dealing with accidental spills and preventing the contamination of soil, water, and runoff. Preparation of a spill containment, control, and countermeasures (SPCC) plan might be required to meet regulatory requirements (e.g., requirements regarding storage of specified chemicals above certain volume thresholds).

Even if a formal plan is not required, preparing one is a good idea. In general, an SPCC plan should include guidance to site personnel on the following:

- Proper notification when a spill occurs;
- Site responsibility with respect to addressing the cleanup of a spill;
- Stopping the source of a spill;
- Cleaning up a spill;
- Proper disposal of materials contaminated by the spill;
- Location of spill response equipment programs; and
- Training for designated on-site personnel.

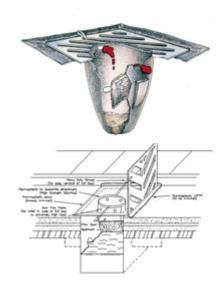
A periodic spill "fire drill" should be conducted to help prepare Town personnel in the event of a spill.

Spill Prevention and Response Measures

Catch Basin Inserts

Catch Basin Inserts (Drain Guards / Sediment Traps) protect our rivers and streams by capturing sediment, debris, oil and grease at storm water catch basins. Catch Basin Inserts are an economical and effective method to protect you from costly clean-up work.

The standard filter material is a non-woven geotextile with built-in overflow ports for cases of abnormally high water flow or over-filled filter bags. Catch Basin Inserts are available with a replaceable 5" x 15" oil absorbent boom that floats to absorb any oil, gas or diesel entering a storm water catch basin.



Urethane Drain Protector

Urethane Drain Protectors are positive sealing drain covers that ensure spills do not enter drains. Drain Protectors are environmentally safe and resistant to chemicals, solvents and hydrocarbons. After use, the Drain Protector can be washed and stored in its tube storage container.



Absorbent Socks

Absorbent socks are flexible tubes used to contain and clean-up spilled fluids. Socks are widely used in industrial applications and are ideal for Spill Kits. Fast spreading spills are quickly stopped with a sock.



Drums & Intermediate Bulk Containers (IBC's)

New and reconditioned steel drums are ideal for storing solid and liquid waste. Poly drums available for durable outdoor storage or for building your own spill kits. Steel and poly drums are available in both tight-head (TH) and full open-head styles (FOH).



Pads & Rolls

Absorbent pads and rolls made from polypropylene fibers are the most popular form of absorbents on the market. Various types of absorbent pads and rolls can be used for different liquids and site applications.

The most widely used absorbent pads and rolls are oil-only (white) and universal (grey). Pads and rolls are great for spills on land, easily absorbing 20 to 25 times their own weight in recovered liquid. Rolls can easily be cut to the exact size required.





Booms

Linkable Absorbent Booms

Absorbent booms are ideal for containing and cleaning up spills on water. Booms repel water and float even when completely saturated. Absorbent booms are constructed with a strong mesh outer skin encasing non-linting and highly absorbent polypropylene filler. Linkable booms come complete with end rings and clips attached to nylon rope running the length of the boom.





Collection basins

Collection basins are permanent structures in which large spills or contaminated storm water is contained and stored before cleanup or treatment. Collection basins are designed to receive spills, leaks, etc., and to prevent pollutants from being released into the environment. Unlike containment dikes, collection basins can receive and contain materials from many locations across a facility.

Containment diking

Containment dikes are temporary or permanent earth or concrete berms or retaining walls that are designed to hold spills. Diking can be used at any industrial facility, but is most common for controlling large spills or releases from liquid storage and transfer areas. Diking can provide one of the best protective measures against the contamination of storm water because it surrounds the area of concern and keeps spilled materials separated from the storm water outside of the diked area.

Curbing

Similar to containment diking, a curb is a barrier that surrounds an area of concern. Unlike diking, curbing is unable to contain large spills and is usually implemented on a small-scale basis. However, curbing is common at many facilities and in small areas where liquids are handled and transferred.

Granular Absorbents

A variety of granular and powdered absorbents are available for the effective clean-up of spills on streets, construction sites and in repair shops. These products absorb spilled liquids of various kinds to greatly lower the viscosity, aiding in the clean-up of the spill.

Sorbents, Gels, and Foams

Sorbents are compounds that immobilize materials by surface absorption or adsorption in the sorbent bulk. Gelling agents interact with the spilled chemical(s) by concentrating and congealing to form a rigid or viscous material more conducive to a mechanical cleanup. Foams are mixtures of air and aqueous solutions of proteins and surfactant-based foaming agents. The primary purpose of foams is to reduce the vapor concentration above the spill surface, thereby controlling the rate of evaporation.

§ 7-105 EMERGENCY AND CORRECTIVE ACTIONS

- (a) Emergency actions
 - (1) In the event of a discharge of hazardous waste or a release of a hazardous material, the person in control of such waste or material shall:
 - (A) Take all appropriate immediate actions to protect human health and the environment including, but not limited to, emergency containment measures and notification as described below; and
 - (B) Take any further clean up actions as may be required and approved by federal, state, or local officials, or corrective actions as specified under **subsection** (b) of this section so that the discharged waste or released material and related contaminated materials no longer present a hazard to human health or the environment.
 - (2) Reporting
 - (A) All discharges and/or releases that meet any of the following criteria shall be immediately reported to the Secretary by the person or persons exercising control over such waste by calling the Waste Management Division at (802) 241-3888, Monday

through Friday, 7:45 a.m. to 4:30 p.m. or the Department of Public Safety, Emergency Management Division at **(800) 641-5005**, 24 hours/day:

- (i) A discharge of hazardous waste, or release of hazardous material that exceeds 2 gallons;
- (ii) A discharge of hazardous waste, or release of hazardous material that is less than or equal to 2 gallons and poses a potential or actual threat to human health or the environment; or
- (iii) A discharge of hazardous waste, or release of hazardous material that equals or exceeds its corresponding reportable quantity under CERCLA as specified under **40 CFR § 302.4.**

Note: Under the Federal Water Pollution Control Act, certain spills of "oil" and/or "hazardous substances" are prohibited and must be reported pursuant to the requirements of **40 CFR Part 110** / Discharge of Oil. Certain spills of hazardous substances must also be reported pursuant to CERCLA. In both cases, the National Response Center must be notified at **(800) 424-8802**. Finally, in addition to federal and state spill reporting, EPCRA requires that spills are also reported to local authorities.

- (B) A written report shall be submitted to the Secretary within ten (10) days following any discharge or release subject to **subsection** (a)(1) of this section. The report should be sent to: The Vermont Department of Environmental Conservation, Waste Management Division, 103 South Main Street, Waterbury, VT 05671-0404. The person responsible for submitting the written report may request that it not be submitted for small discharges and/or releases that were reported pursuant to subsection (a)(2)(A) of this section, and that have been entirely remediated within the ten (10) day period immediately following the discharge and/or release
- (3) If the discharge or release occurred during transportation, the transporter shall, in addition to notifying the Secretary:
 - (A) Notify the National Response Center at (800) 424-8802 or (202) 426-2675, if required by **49 CFR § 171.15**; and
 - (B) Report in writing to the Director, Office of Hazardous Materials Regulations, Materials Transportation Bureau, Department of Transportation, Washington, D.C. 20590, if required by **49 CFR § 171.16**; and
 - (C) A water (bulk shipment) transporter who has discharged hazardous wastes must give the same notice as required by **33 CFR § 153.203** for oil and hazardous substances.
- (4) If a discharge or release occurs and the Secretary determines that immediate removal of the waste is necessary to protect human health or the environment, the Secretary may authorize its removal by unpermitted transporters without the preparation of a manifest. Such hazardous waste may be transported to a site authorized by the Secretary under the provisions of § 7-503 to temporarily accept hazardous waste generated during an emergency cleanup of a discharge or release.
- (5) In the case of an explosives or munitions emergency response, if a Federal, State, Tribal or local official acting within the scope of his or her official responsibilities, or an explosives or munitions emergency response specialist, determines that immediate removal of the material or waste is necessary to protect human health or the environment, that official or specialist may authorize the removal of the material or waste by transporters who do not have EPA identification numbers or hold Vermont hazardous waste transportation permits and without the preparation of a manifest. In the case of emergencies involving military munitions, the responding military emergency response specialist's organizational unit must retain records for three years identifying the dates of the response,

the responsible persons responding, the type and description of material addressed, and its disposition.

- (6) All clean up debris and residues that are hazardous waste must be transported ultimately to either:
 - (A) A designated facility;

they become available.

- (B) A person authorized by the Secretary to use such waste if the waste has been delisted pursuant to § 7-218;
- (C) Some other location specified and authorized by the Secretary to receive clean up debris and residues if the waste has been delisted pursuant to § 7-218; or
- (D) For hazardous waste not defined as hazardous in 40 CFR Part 261 (i.e., waste regulated as hazardous by Vermont), to a facility, that is not a designated facility, located in a state other than Vermont provided the facility can receive such waste under applicable state and local laws, regulations and ordinances.

(b) Corrective actions

- (1) If a discharge of hazardous waste, or a release of hazardous material has not been adequately addressed under **subsection** (a)(1)(A) of this section the Secretary may require that the person or persons responsible pursuant to 10 V.S.A. § 6615 complete the following:
 - (A) Engage the services of an environmental consultant experienced in the investigation and remediation of hazardous waste-contaminated sites; and
 - (B) Within thirty (30) days from either the date of the discharge/release or the date that the release was discovered if the date of discharge/release is not known, or within a period of time established by an alternative schedule approved by the Secretary, submit for approval by the Secretary a work plan for an investigation of the contaminated site (i.e., site investigation) prepared by the environmental consultant. The site investigation shall define the nature, degree and extent of the contamination; and shall assess potential impacts to human health and the environment (refer to the document titled: "Site Investigation Procedure" which is available from the Secretary upon request); and
 - (C) Perform the site investigation within either ninety (90) days of receiving written approval of the work plan by the Secretary, or a period of time established by an alternative schedule approved by the Secretary. A report detailing the findings of the site investigation shall be sent to the Secretary for review; and
 - (D) Within either thirty (30) days from the date of final acceptance of the site investigation report by the Secretary, or a period of time established by an alternative schedule approved by the Secretary, submit a corrective action plan prepared by the environmental consultant (refer to the document titled:
 - "Corrective Action Guidance" which is available from the Secretary upon request); and (E) Implement the corrective action plan within either ninety (90) days of receiving written approval of the plan by the Secretary, or a period of time established by an alternative schedule approved by the Secretary. The corrective action activity shall continue until the contamination is remediated to levels approved by the Secretary; and (F) Submit to the Secretary all investigative, corrective action and monitoring reports, and all analytical results related to subsections (b)(1)(C) through (E) of this section, as
- (2) A used or fired military munition is a waste and is potentially subject to corrective action authorities pursuant to 10 V.S.A. § 6615, and the process described by subsection (b)(1) of this section if the munition lands off-range and is not promptly rendered safe or retrieved. Any imminent and substantial threats associated with any remaining material must be addressed. If remedial action is infeasible, the operator of the range must maintain a record of the event for as long as any threat remains. The record must include the type of munition and its location (to the extent the location is known).

§ 7-106 LAND DISPOSAL RESTRICTIONS

(a) Certain hazardous wastes shall not be disposed of in or on the land. **40 CFR Part 268**, which is hereby incorporated by reference, except for 40 CFR §§ 268.5, 268.6, and 268.42(b), identifies those wastes which shall not be land disposed and describes the limited circumstances under which an otherwise prohibited waste may continue to be land disposed. The authority for implementing the CFR sections not incorporated by reference remains with the EPA.

Note: A copy of 40 CFR Part 268 (the Land Disposal Restrictions rule), as incorporated by these regulations, is available from the Secretary upon request.

- (b) In addition to the prohibitions of **40 CFR Part 268**, the Secretary may restrict the land disposal of any hazardous waste in the State of Vermont:
 - (1) Which may present an undue risk to human health or the environment, immediately or over a period of time; or
 - (2) Which would be incompatible with the **groundwater protection rule and strategy** of chapter 12 of the environmental protection rules.
- (c) Dilution of hazardous waste subject to the land disposal restrictions of 40 CFR Part 268 is prohibited pursuant to 40 CFR § 268.3.

§ 7-107 ENFORCEMENT

- (a) Information that the generation, transportation, treatment, storage or disposal of hazardous waste may present an actual or potential threat to human health or the environment, or is a violation of the 10 V.S.A. chapter 159, or these regulations, or any term or condition of certification, order, or assurance, may serve as grounds for an enforcement action by the Secretary, including, but not limited to:
 - (1) After notice and opportunity for hearing, issuing an order directing any person to take such steps as are necessary to:
 - (A) Immediately cease and desist any operation or practice;
 - (B) Correct or prevent environmental damage likely to result from any deficiency in operation or practice;
 - (C) Suspend or revoke any certification and require temporary or permanent cessation of the operation of such facility;
 - (2) A request that the Attorney General or appropriate State's Attorney commence an action for injunctive relief, the imposition of penalties and fines provided in 10 V.S.A. § 6612 and other relief as may be appropriate.
 - (3) An order for reimbursement to any agency of federal, state, or local government from any person whose act caused governmental expenditures under 10 V.S.A § 1283.
 - (4) All other powers of enforcement available to the Secretary through 10 V.S.A., chapter 201.
- (b) The hearing by the Secretary identified under **subsection** (a)(1) of this section shall be conducted as a contested case. Pursuant to 10 V.S.A. § 6610(b), the Secretary may issue an emergency order without a prior hearing when an ongoing violation presents an immediate threat of substantial harm to the environment or an immediate threat to public health. An emergency order shall be effective upon actual notice to the person against whom the order is issued. Any person to whom an emergency order is issued shall be given the opportunity for a hearing within five (5) business days of the date the order is issued.
- (c) Inspections, investigations, and property access (10 V.S.A. § 8005)
 - (1) Inspections and investigations
 - (A) An investigator may perform routine inspections to determine compliance.
 - (B) An investigator may investigate upon receipt or discovery of information that an activity is being or has been conducted that may constitute or cause a violation.

- (C) An investigator, upon presentation of credentials, may seek permission to inspect or investigate any portion of the property, fixtures, or other appurtenances belonging to or used by a person whose activity is required to be in compliance. The investigator shall state the purpose of the inspection or investigation. An inspection or investigation may include monitoring, sampling, testing, and copying of any records, reports, or other documents relating to the purposes to be served by compliance.
- (D) If permission for an inspection or investigation is refused, the investigator may seek an access order from the district or superior court in whose jurisdiction the property is located enabling the investigator to perform the inspection or investigation.

(2) Access orders

- (A) If access has been refused, an access order may be sought pursuant to either 10 V.S.A. § 8005 or 10 V.S.A. § 6609.
- (B) Issuance of an access order shall not negate the Secretary's authority to initiate criminal proceedings in the same matter by referring the matter to the office of the attorney general or a state's attorney.
- (d) In an action to enforce these regulations, anyone raising a claim that a certain material is not a hazardous waste, or is exempt from regulation as hazardous waste, must demonstrate that there is a known market or disposition for the material, and that they meet the terms of the exclusion or exemption. Appropriate documentation (such as contracts showing that a second person uses the material as an ingredient in a production process) to demonstrate that the material is not a waste, or is exempt from regulation, must be provided. Owners and operators of facilities claiming that they are actually recycling materials must show that they have the necessary equipment to do so.